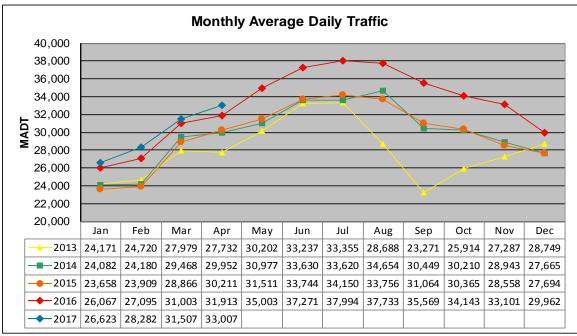
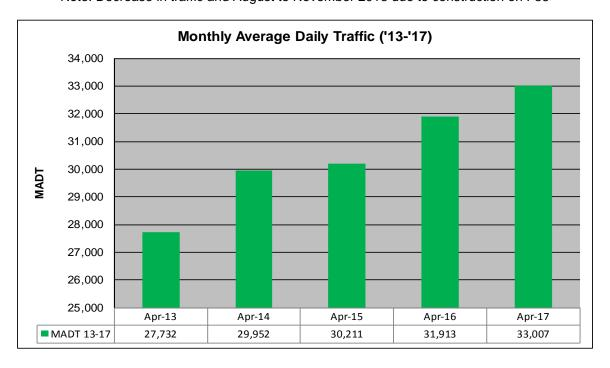
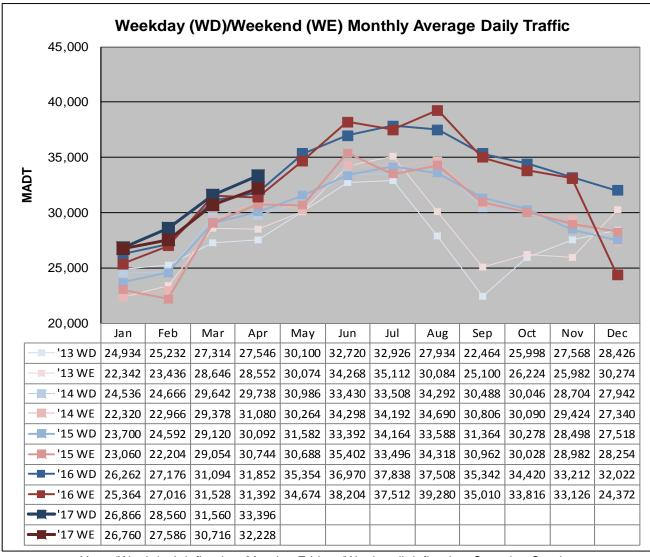
MONTHLY REPORT, STATION NO. 208 (ATR) APRIL 2017

Station	Measurement: V	OLUME/SPEED	D/CLASS	
Route: I-35	Route Direction: N/S		Lanes: 4	
County: Steele			Closest City: Owatonna	
Functional Class: Urban Principal Arterial - Interstate				
Location: .6 MI N OF CSAH9, N OF OWATONNA				
Ref Post: 046+00.100	True Mile: 45.919		Sequence No. 9832	
Volume: 990,196		MADT: 33,007		
Weekday (M-F) MADT: 33,396		Weekend (Sa-Su) MADT: 32,228		



Note: Decrease in traffic and August to November 2013 due to construction on I-35





Note: 'Weekday' defined as Monday-Friday, 'Weekend' defined as Saturday-Sunday

