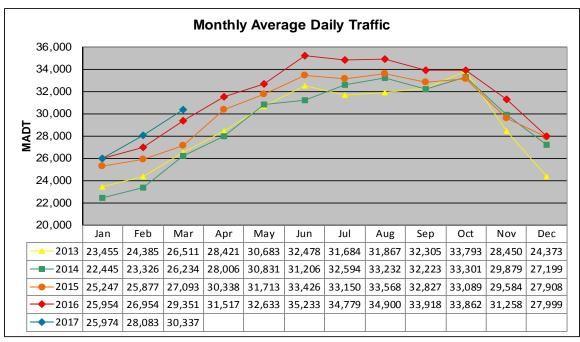
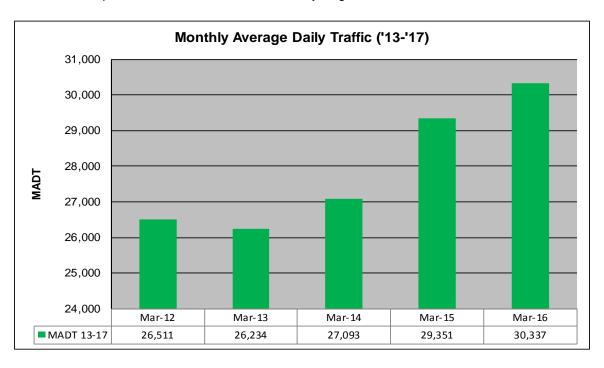
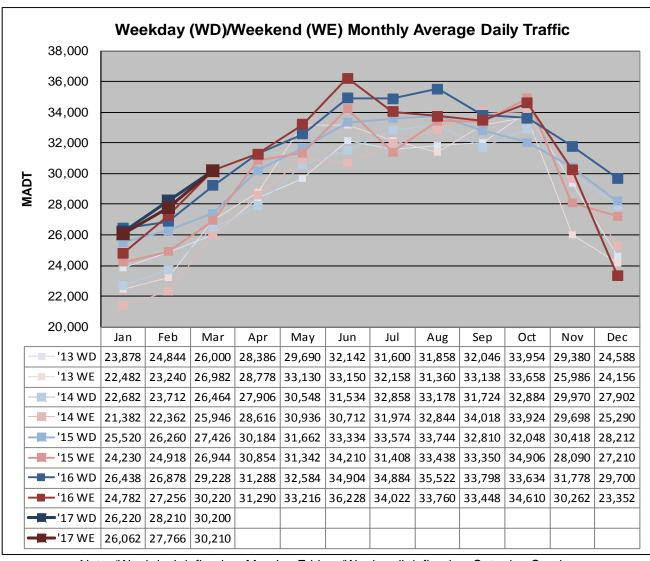
MONTHLY REPORT, STATION NO. 382 (ATR) MARCH 2017

Station	Measurement: V	OLUME/SPEED/	CLASS
Route: TH 52	Route Direction: N/S		Lanes: 4
County: Dakota		Closest City: Coates	
Functio	nal Class: Rural	Principal Arterial	- Other
Locati	ion: N OF 180TH	ST E, S OF CO	ATES
Ref Post: 111+00.966	True Mile: 112.328		Sequence No. 9871
Volume: 940,443		MADT: 30,337	
Weekday (M-F) MADT: 30,200		Weekend (Sa-Su) MADT: 30,210	



Note: Increase in traffic September to November 2013 and July/August/October/November 2014 due to detour from TH 3





Note: 'Weekday' defined as Monday-Friday, 'Weekend' defined as Saturday-Sunday

