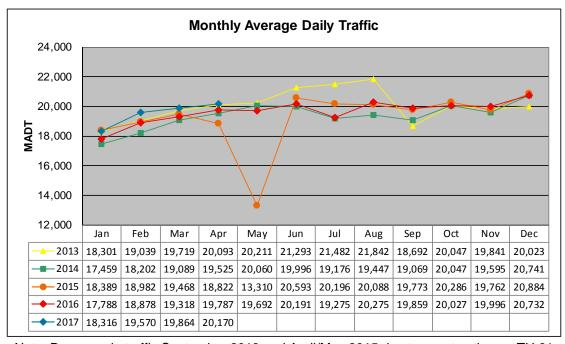
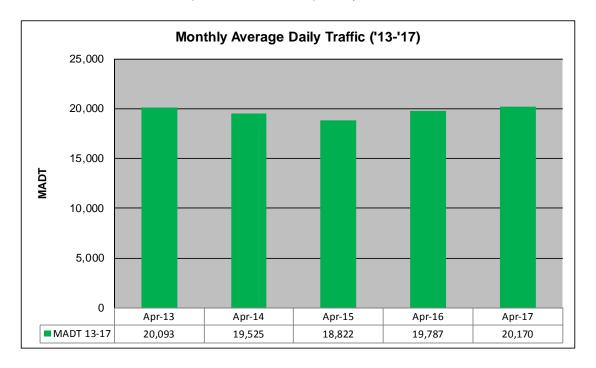
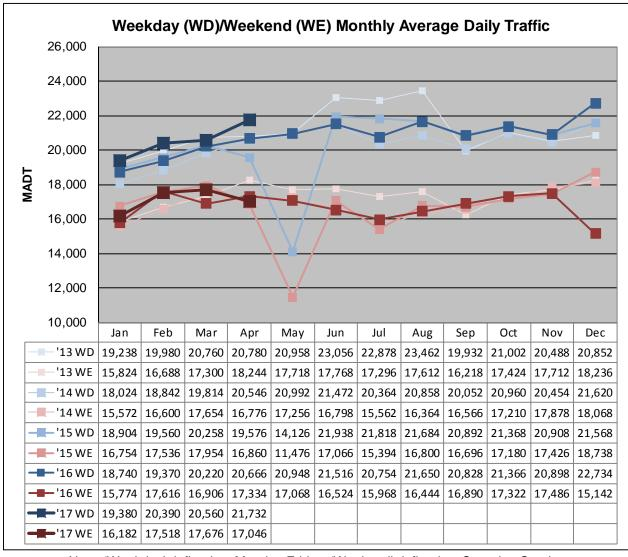
## MONTHLY REPORT, STATION NO. 464 (ATR) APRIL 2017

Station I	Measurement: VC	DLUME/SPEED/C	LASS	
Route: CSAH 20	Route Direction: E/W		Lanes: 4	
County: Ramsey	,		Closest City: Maplewood	
Fui	nctional Class: Ui	ban Minor Arterial		
Loc	ation: E OF TH61	I IN MAPLEWOOI	)	
Ref Post: 000+00.870	True Mile: 8.986		Sequence No. 9912	
Volume: 605,095		MADT: 20,170		
Weekday (M-F) MADT: 21,732		Weekend (Sa-Su) MADT: 17,046		



Note: Decrease in traffic September 2013 and April/May 2015 due to construction on TH 61





Note: 'Weekday' defined as Monday-Friday, 'Weekend' defined as Saturday-Sunday

