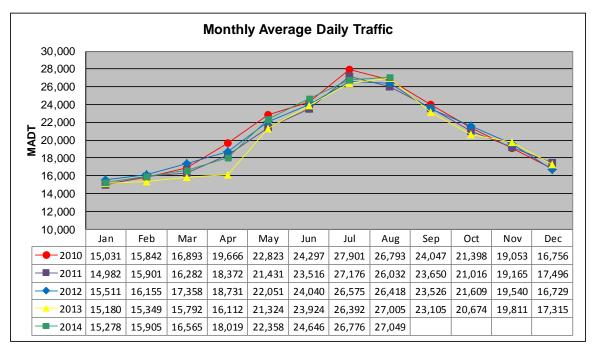
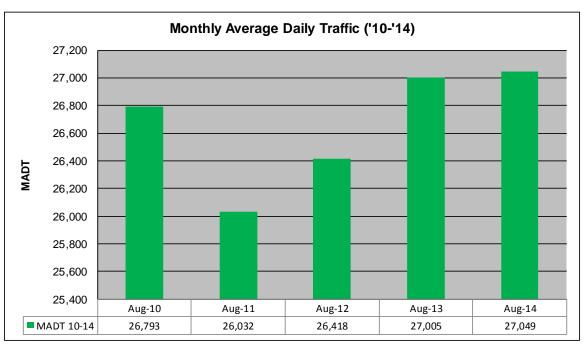
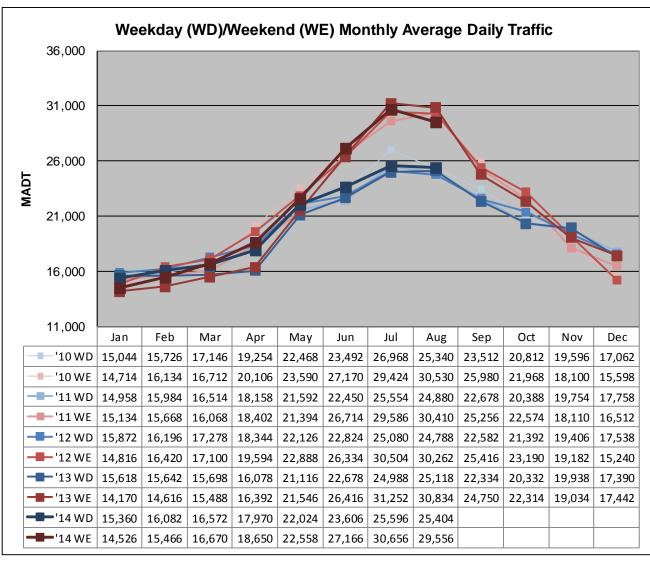
MONTHLY REPORT, STATION NO. 187 (ATR) AUGUST 2014

Station Measurement: VOLUME/SPEED/CLASS			
Route: TH 10	Route Direction: N/S		Lanes: 4
County: Benton		Closest City: Rice	
Functional Class: Rural Principal Arterial - Other			
Location: .8 MI S OF CR40 (155TH ST NW), N OF RICE			
Ref Post: 160+00.404	True Mile: 163.637		Sequence No. 6775
Volume: 838,509		MADT: 27,049	
Weekday (M-F) MADT: 25,404		Weekend (Sa-Su) MADT: 29,556	







Note: 'Weekday' defined as Monday-Friday, 'Weekend' defined as Saturday-Sunday

