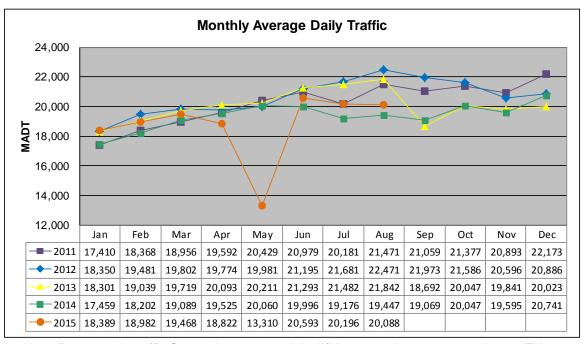
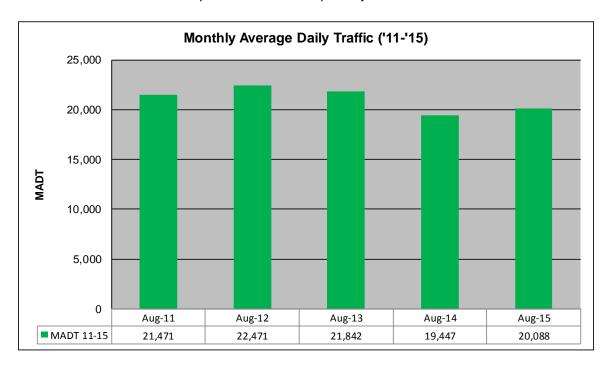
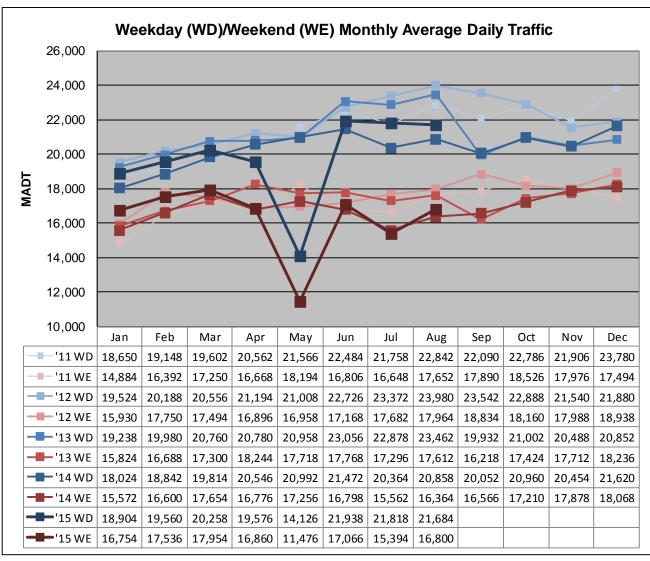
MONTHLY REPORT, STATION NO. 464 (ATR) AUGUST 2015

Station Measurement: VOLUME/SPEED/CLASS			
Route: CSAH 20	Route Direction: E/W		Lanes: 4
County: Ramsey		Closest City: Maplewood	
Functional Class: Urban Minor Arterial			
Location: E OF TH61 IN MAPLEWOOD			
Ref Post: 000+00.870	True Mile: 8.986		Sequence No. 9912
Volume: 622,720		MADT: 20,088	
Weekday (M-F) MADT: 21,684		Weekend (Sa-Su) MADT: 16,860	



Note: Decrease in traffic September 2013 and April/May 2015 due to construction on TH 61





Note: 'Weekday' defined as Monday-Friday, 'Weekend' defined as Saturday-Sunday

