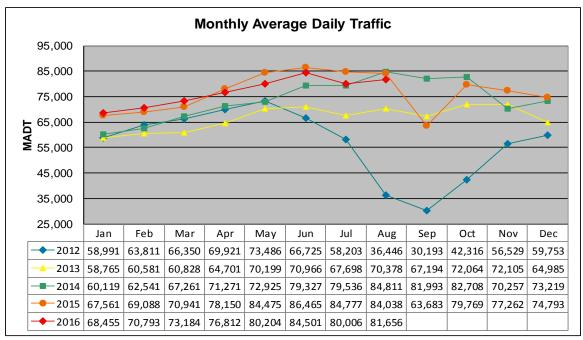
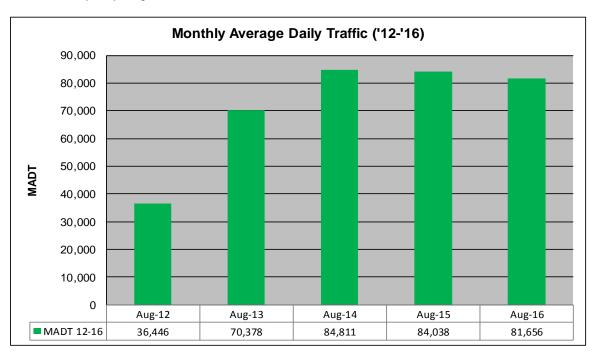
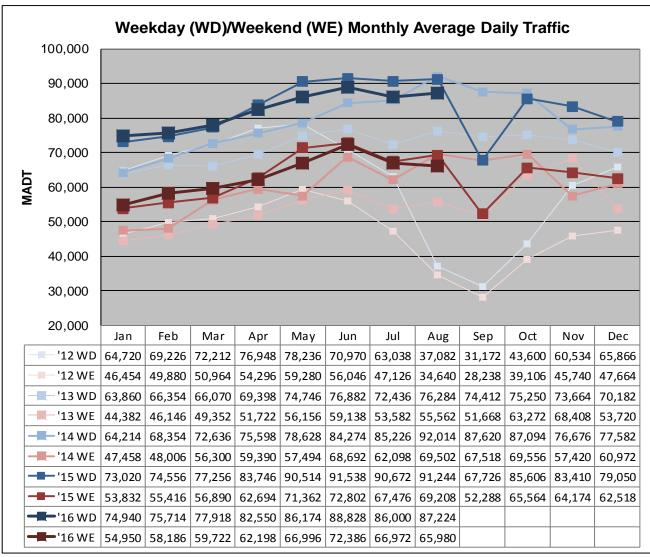
MONTHLY REPORT, STATION NO. 341 (ATR) AUGUST 2016

Station	Measurement: V	OLUME/SPEED/	CLASS
Route: I-694	Route Direction: N/S		Lanes: 4
County: Washington		Closest City: Oakdale	
Functiona	al Class: Urban P	rincipal Arterial - I	nterstate
Location:	S OF CSAH35 (50TH ST N) IN O	AKDALE
Ref Post: 053+00.290	True Mile: 53.237		Sequence No. 9858
Volume: 2,531,336		MADT: 81,656	
Weekday (M-F) MADT: 87,224		Weekend (Sa-Su) MADT: 65,980	



Note: Decrease in traffic June to November 2012 due to construction on I-694... Increase in traffic November 2013, June to October 2014, and May/July/August/October 2015 due to detour from TH 36





Note: 'Weekday' defined as Monday-Friday, 'Weekend' defined as Saturday-Sunday

