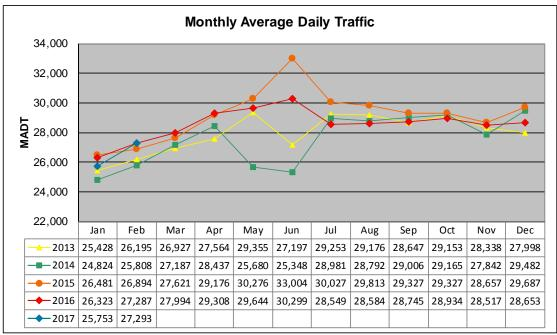
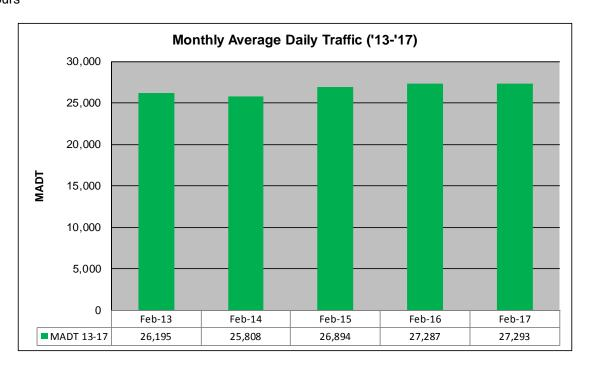
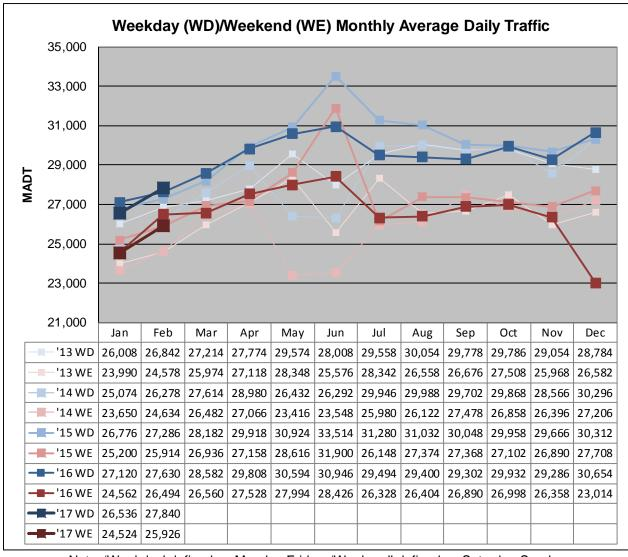
MONTHLY REPORT, STATION NO. 420 (ATR) FEBRUARY 2017

Station Measurement: VOLUME				
Route: CSAH 42	Route Direction: E/W		Lanes: 6	
County: Dakota	C		losest City: Burnsville	
Functional Class: Urban Other Principal Arterial				
Location: W OF MSAS101 (PORTLAND AVE) IN BURNSVILLE				
Ref Post: 003+00.070	True Mile: 3.07		Sequence No. 9892	
Volume: 764,205		MADT: 27,293		
Weekday (M-F) MADT: 27,840		Weekend (Sa-Su) MADT: 25,926		



Note: Decrease in traffic June 2013 and May/June 2014 due to construction on CSAH 42... Increase in traffic June 2015 due to detours





Note: 'Weekday' defined as Monday-Friday, 'Weekend' defined as Saturday-Sunday

