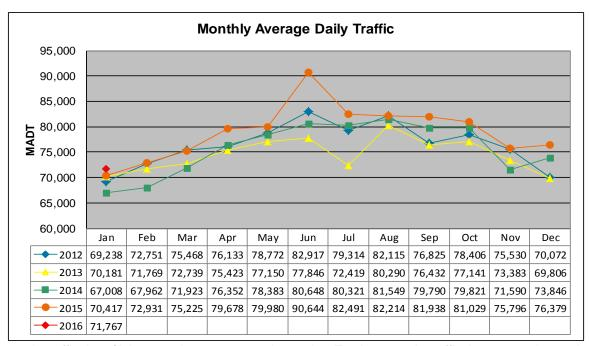
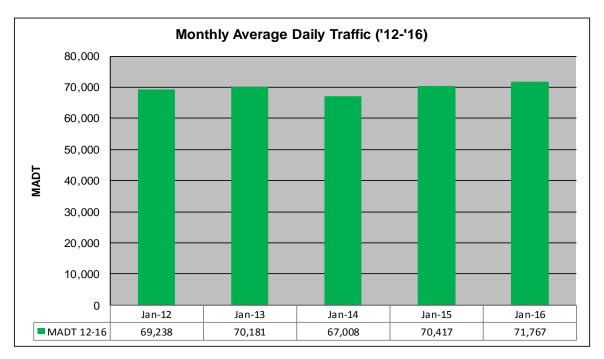
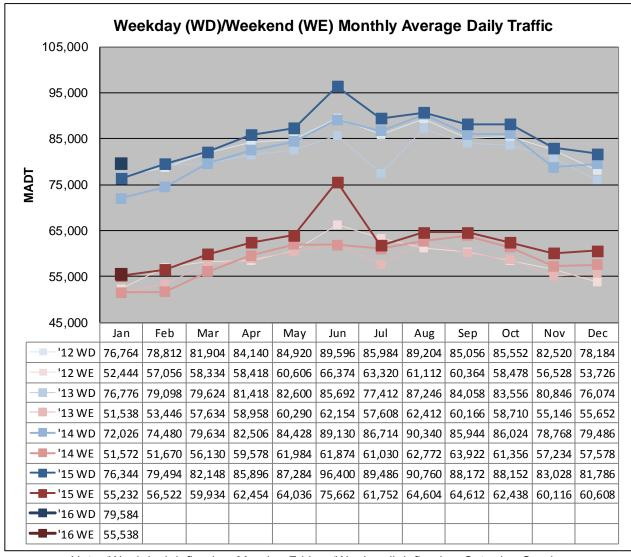
MONTHLY REPORT, STATION NO. 336 (ATR) JANUARY 2016

	Station Measure	ment: VOLUME		
Route: I-35E	Route Direction: N/S		Lanes: 6	
County: Dakota			Closest City: Eagan	
Functional Class: Urban Principal Arterial - Interstate				
Location: N	OF MSAS102 (D	EERWOOD DE	R) IN EAGAN	
Ref Post: 095+00.422	True Mile: 95.48		Sequence No. 9854	
Volume: 2,224,782		MADT: 71,767		
Weekday (M-F) MADT: 79,584		Weekend (Sa-Su) MADT: 55,538		



Note: Decrease in traffic June/July 2013 due to construction on I-35E... Increase in traffic June 2015 due to detour from MN 77





Note: 'Weekday' defined as Monday-Friday, 'Weekend' defined as Saturday-Sunday

