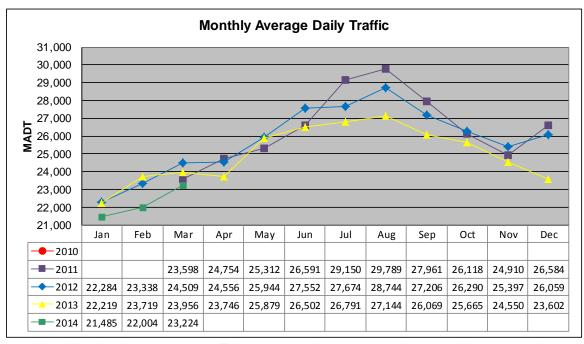
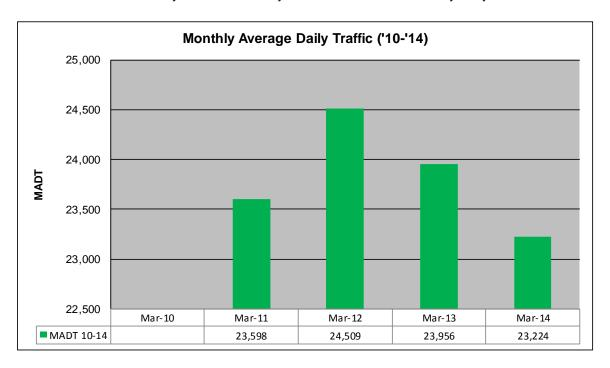
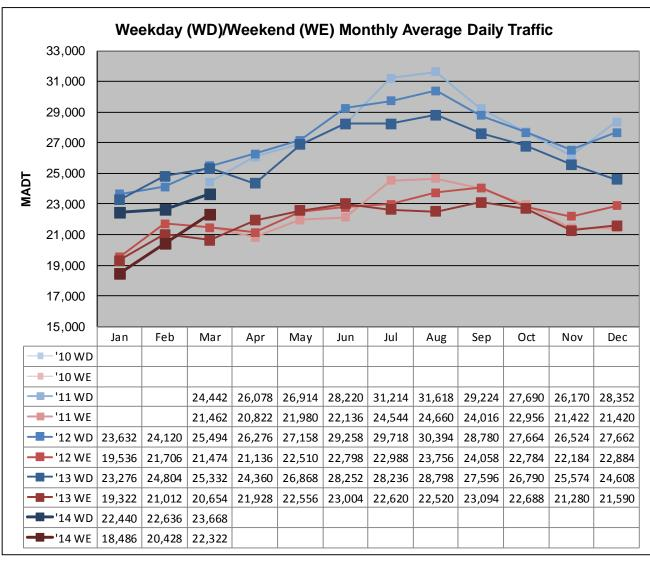
MONTHLY REPORT, STATION NO. 110 (ATR) MARCH 2014

(Station Measure	ment: VOLUME		
Route: TH 53	Route Direction: N/S		Lanes: 4	
County: St Louis			Closest City: Duluth	
Function	nal Class: Urban	Other Principal	Arterial	
Location: SE C	OF CSAH6 (MAF	PLE GROVE RD) IN DULUTH	
Ref Post: 005+00.000	True Mile: 6.129		Sequence No. 9827	
Volume: 719,940		MADT: 23,224		
Weekday (M-F) MADT: 23,668		Weekend (Sa-Su) MADT: 22,322		



Note: No data January 2010 to February 2011 due to sensors destroyed by construction





Note: 'Weekday' defined as Monday-Friday, 'Weekend' defined as Saturday-Sunday

