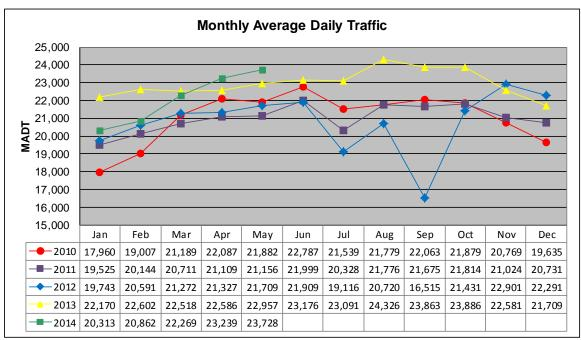
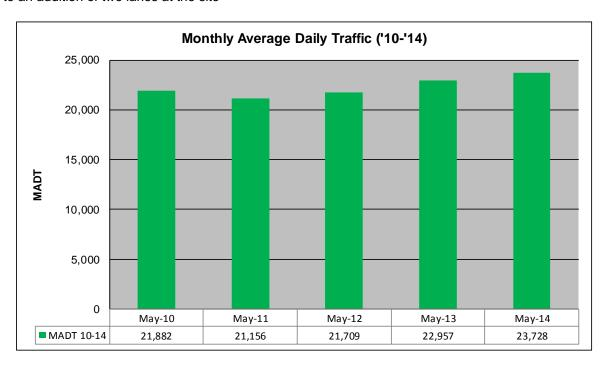
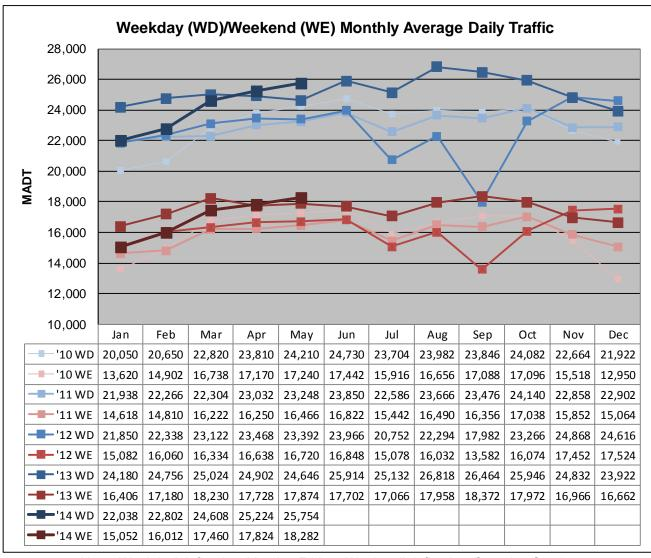
## MONTHLY REPORT, STATION NO. 212 (ATR) MAY 2014

Station Measurement: VOLUME/SPEED/CLASS			
Route: TH 14	Route Direction: E/W		Lanes: 6
County: Olmsted	Clo		losest City: Rochester
Functional Class: Urban Other Principal Arterial			
Location: E OF CR104 (60TH AVE NW), W OF ROCHESTER			
Ref Post: 207+00.260	True Mile: 209.205		Sequence No. 6755
Volume: 735,556		MADT: 23,728	
Weekday (M-F) MADT: 25,754		Weekend (Sa-Su) MADT: 18,282	



Note: Decrease in traffic July to September 2012 due to construction on TH 14; Increase in traffic beginning November 2012 due to an addition of two lanes at the site





Note: 'Weekday' defined as Monday-Friday, 'Weekend' defined as Saturday-Sunday

