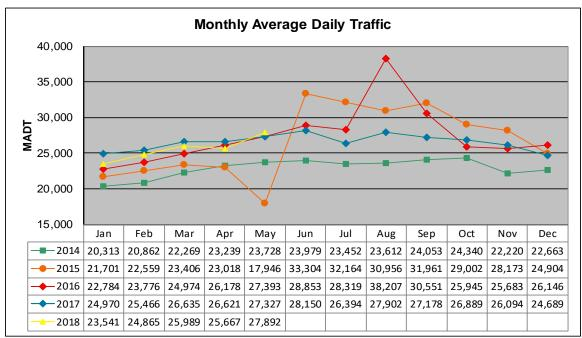
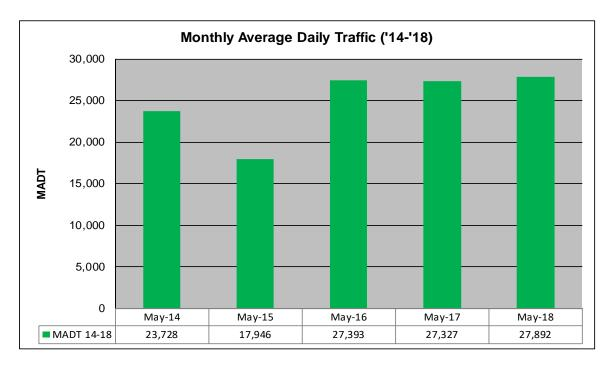
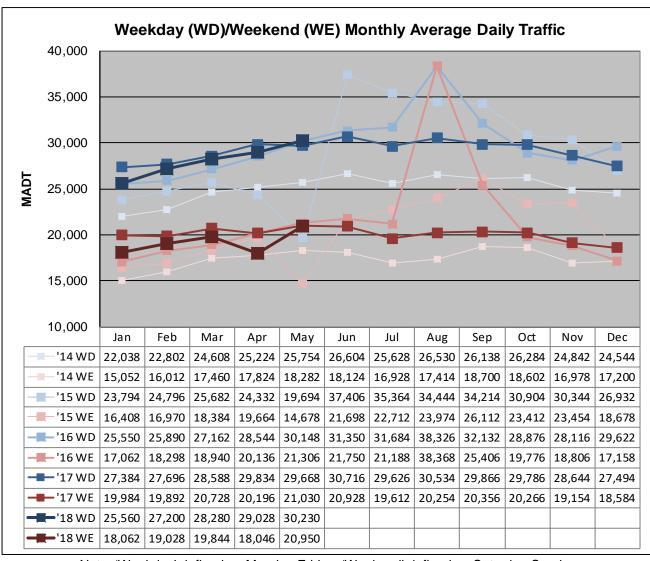
MONTHLY REPORT, STATION NO. 212 (ATR) MAY 2018

Station Measurement: VOLUME/SPEED/CLASS			
Route: TH 14	Route Direction: E/W		Lanes: 6
County: Olmsted	Clo		osest City: Rochester
Functional Class: Urban Other Principal Arterial			
Location: E OF CR104 (60TH AVE NW), W OF ROCHESTER			
Ref Post: 207+00.260	True Mile: 209.205		Sequence No. 6755
Volume: 864,638		MADT: 27,892	
Weekday (M-F) MADT: 30,230		Weekend (Sa-Su) MADT: 20,950	



Note: Decrease in traffic May 2015 due to construction on TH 14... Increase in traffic June to December 2015 and April to September 2016 due to detours





Note: 'Weekday' defined as Monday-Friday, 'Weekend' defined as Saturday-Sunday

