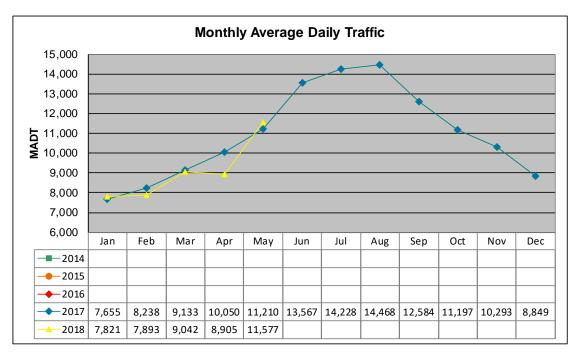
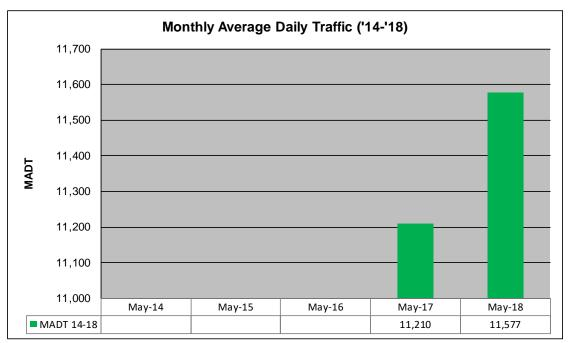
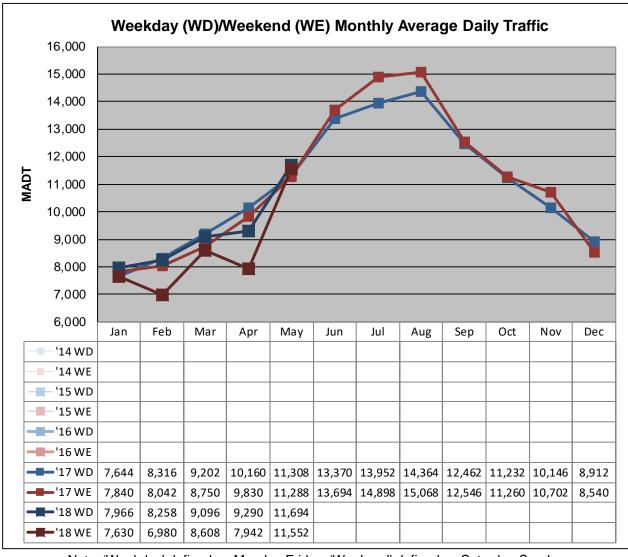
MONTHLY REPORT, STATION NO. 49 (WIM) MAY 2018

Station Mea	surement: VOLU	ME/SPEED/CLAS	SS/WEIGHT	
Route: I-90	Route Direction: E/W		Lanes: 4	
County: Nobles	County: Nobles		Closest City: Worthington	
Functiona	al Class: Urban P	rincipal Arterial - I	nterstate	
Location: .4 MI E OF CSAH25 (DIAGONAL RD) IN WORTHINGTON				
Ref Post: 042+00.661	True Mile: 42.653		Sequence No. 3718	
Volume: 358,888		MADT: 11,577		
Weekday (M-F) MADT: 11,694		Weekend (Sa-Su) MADT: 11,552		







Note: 'Weekday' defined as Monday-Friday, 'Weekend' defined as Saturday-Sunday

