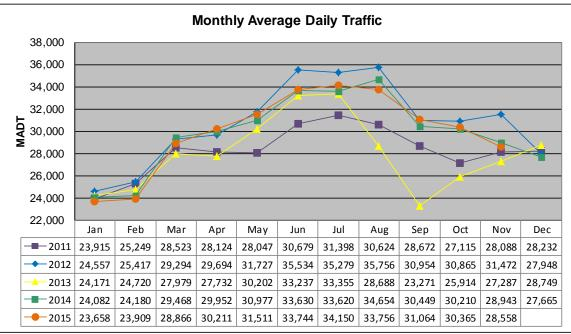
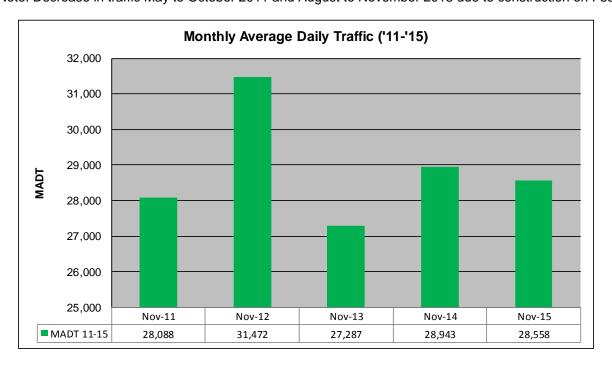
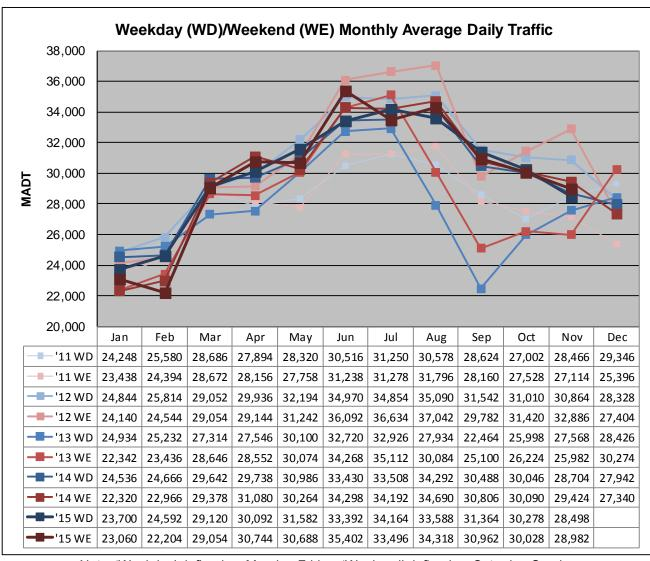
MONTHLY REPORT, STATION NO. 208 (ATR) NOVEMBER 2015

Station Measurement: VOLUME/SPEED/CLASS				
Route: I-35	Route Direction: N/S		Lanes: 4	
County: Steele	CI		losest City: Owatonna	
Functional Class: Urban Principal Arterial - Interstate				
Location: .6 MI N OF CSAH9, N OF OWATONNA				
Ref Post: 046+00.100	True Mile: 45.919		Sequence No. 9832	
Volume: 856,742		MADT: 28,558		
Weekday (M-F) MADT: 28,498		Weekend (Sa-Su) MADT: 28,982		



Note: Decrease in traffic May to October 2011 and August to November 2013 due to construction on I-35





Note: 'Weekday' defined as Monday-Friday, 'Weekend' defined as Saturday-Sunday

