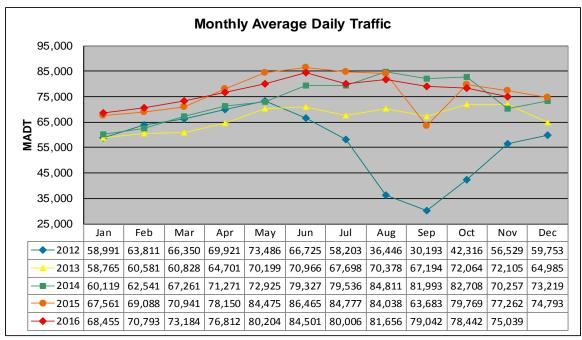
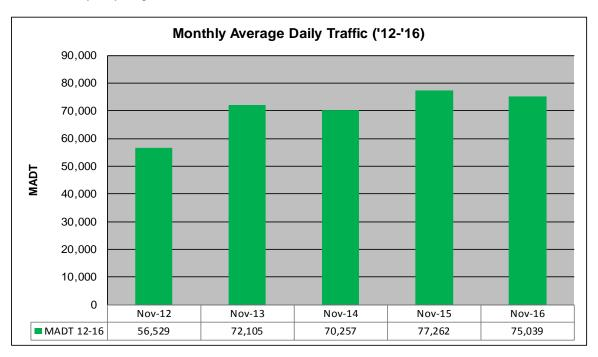
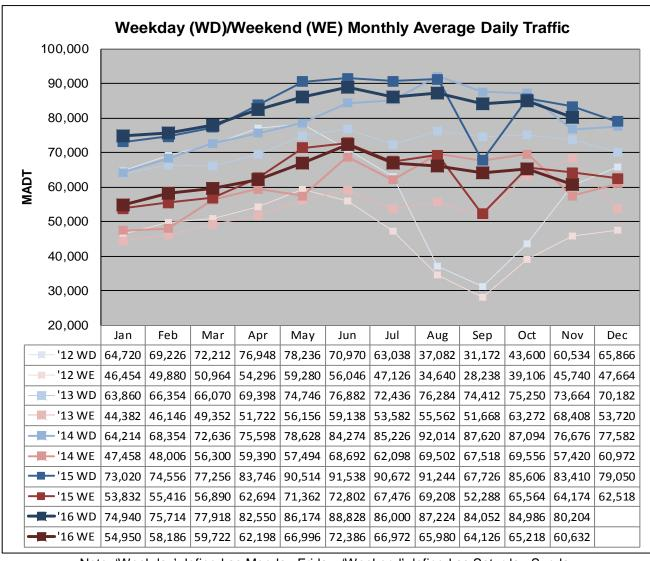
MONTHLY REPORT, STATION NO. 341 (ATR) NOVEMBER 2016

Weekday (M-F) MADT: 80,204		Weekend (Sa-Su) MADT: 60,632	
Volume: 2,251,158		MADT: 75,039	
Ref Post: 053+00.290	True Mile: 53.237		Sequence No. 9858
Location: S OF CSAH35 (50TH ST N) IN OAKDALE			
Functional Class: Urban Principal Arterial - Interstate			
County: Washington		Closest City: Oakdale	
Route: I-694	Route Direction: N/S		Lanes: 4
Station	Measurement: V	OLUME/SPEED)/CLASS



Note: Decrease in traffic June to November 2012 due to construction on I-694... Increase in traffic November 2013, June to October 2014, and May/July/August/October 2015 due to detour from TH 36





Note: 'Weekday' defined as Monday-Friday, 'Weekend' defined as Saturday-Sunday

