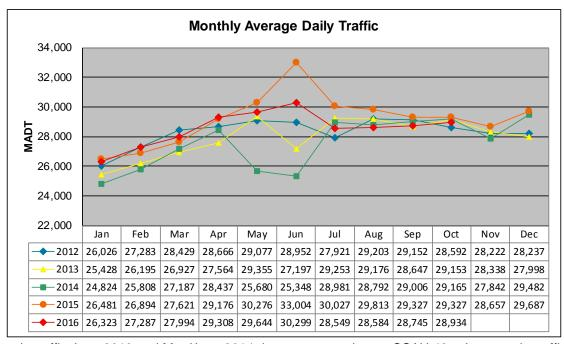
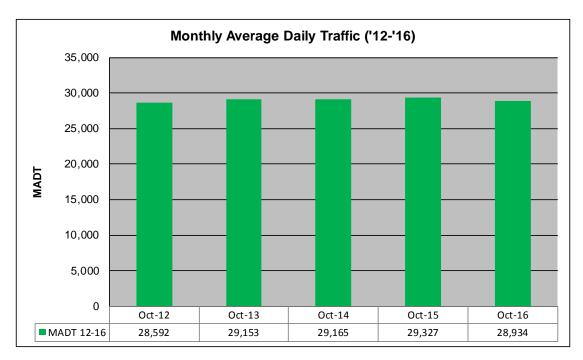
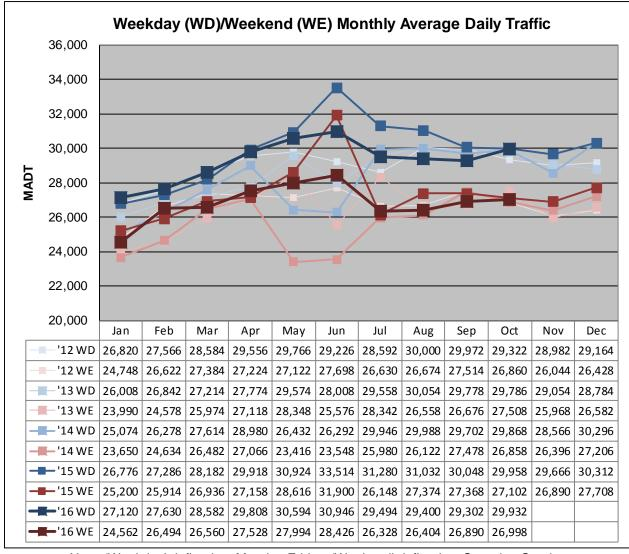
MONTHLY REPORT, STATION NO. 420 (ATR) OCTOBER 2016

	Station Measure	ment: VOLUME	
Route: CSAH 42	Route Direction: E/W		Lanes: 6
County: Dakota		Closest City: Burnsville	
Function	nal Class: Urban	Other Principal	Arterial
Location: W OF	MSAS101 (POF	RTLAND AVE) IN	N BURNSVILLE
Ref Post: 003+00.070	True Mile: 3.07		Sequence No. 9892
Volume: 896,953		MADT: 28,934	
Weekday (M-F) MADT: 29,932		Weekend (Sa-Su) MADT: 26,998	



Note: Decrease in traffic June 2013 and May/June 2014 due to construction on CSAH 42... Increase in traffic June 2015 due to detours





Note: 'Weekday' defined as Monday-Friday, 'Weekend' defined as Saturday-Sunday

