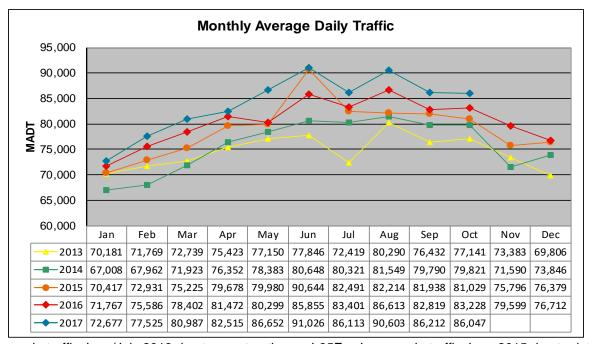
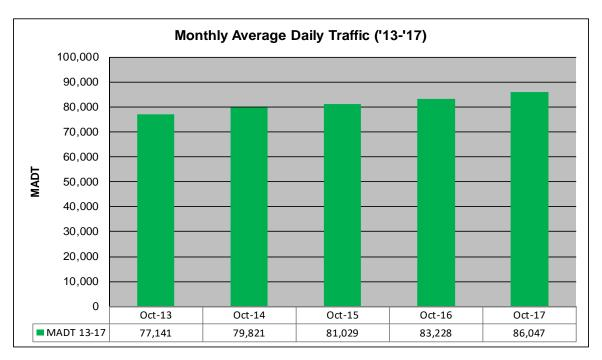
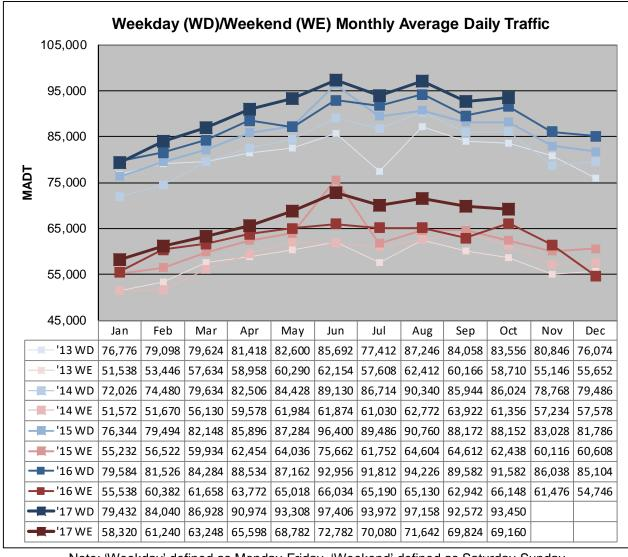
MONTHLY REPORT, STATION NO. 336 (ATR) OCTOBER 2017

Station Measurement: VOLUME			
Route: I-35E	Route Direction: N/S		Lanes: 6
County: Dakota		Closest City: Eagan	
Functional Class: Urban Principal Arterial - Interstate			
Location: N OF MSAS102 (DEERWOOD DR) IN EAGAN			
Ref Post: 095+00.422	True Mile: 95.48		Sequence No. 9854
Volume: 2,667,468		MADT: 86,047	
Weekday (M-F) MADT: 93,450		Weekend (Sa-Su) MADT: 69,160	



Note: Decrease in traffic June/July 2013 due to construction on I-35E... Increase in traffic June 2015 due to detour from MN 77





Note: 'Weekday' defined as Monday-Friday, 'Weekend' defined as Saturday-Sunday

