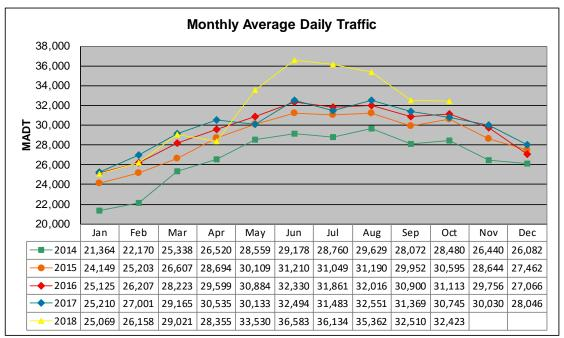
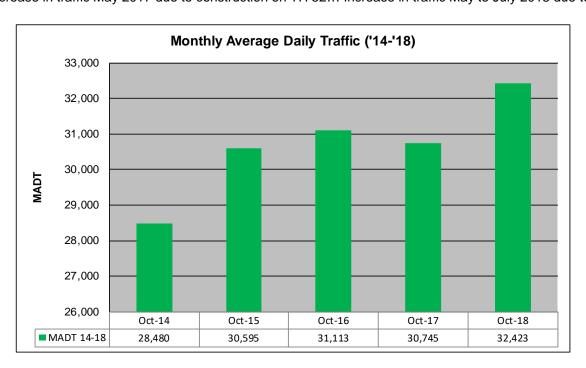
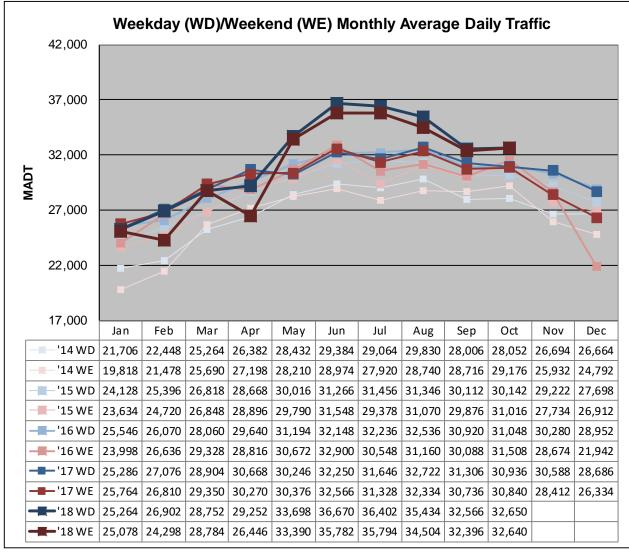
MONTHLY REPORT, STATION NO. 32 (WIM) OCTOBER 2018

Station Measurement: VOLUME/SPEED/CLASS			
Route: TH 52	Route Direction: N/S		Lanes: 4
County: Olmsted		Closest City: Oronoco	
Functional Class: Rural Principal Arterial - Other			
Location: .25 MI N OF CSAH12 (100TH ST NW), S OF ORONOCO			
Ref Post: 066+00.000	True Mile: 65.344		Sequence No. 67740
Volume: 1,005,115		MADT: 32,423	
Weekday (M-F) MADT: 32,650		Weekend (Sa-Su) MADT: 32,640	



Note: Decrease in traffic May 2017 due to construction on TH 52... Increase in traffic May to July 2018 due to detours





Note: 'Weekday' defined as Monday-Friday, 'Weekend' defined as Saturday-Sunday

